
## WELLOME TO ST'AT'IM (TERRITORY

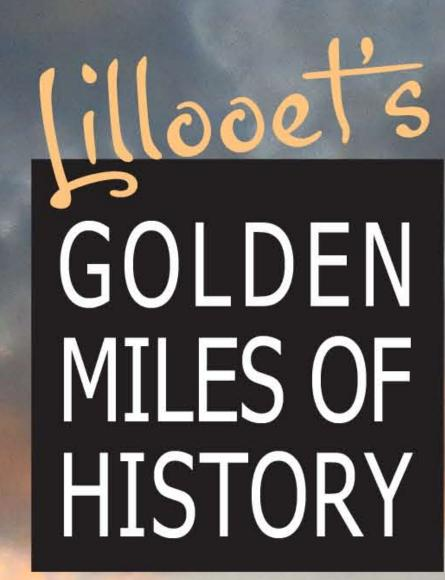
TSUWALHKÁLH TI TMÍCWA (THE LAND IS OURS). THE ST'ÁT'IMC HOLD TITLE, RIGHTS AND OWNERSHIP TO OUR TERRITORIAL LANDS AND RESOURCES. WE ARE ÚCWALMICW (THE PEOPLE OF THE LAND). WE ARE A NATION, NOT AN INTEREST GROUP. AS PROCLAIMED BY OUR ANCESTORS IN THE DECLARATION OF THE LILLOOET TRIBE, MAY 10, 1911: "WE CLAIM THAT WE ARE THE RIGHTFUL OWNERS OF OUR TRIBAL TERRITORY AND EVERYTHING PERTAINING THERETO. WE HAVE ALWAYS LIVED IN OUR COUNTRY; AT NO TIME HAVE WE EVER DESERTED IT OR LEFT IT TO OTHERS." THE SOURCE OF THESE RIGHTS IS ST'ÁT'IMC LAW.

WE, THE ST'AT'IMC, VIEW OUR TERRITORY AS THE BASIS FOR OUR SURVIVAL. WE ACKNOWLEDGE THE CREATOR AND OUR RESPONSI-BILITY AS CARETAKERS OF OUR TERRITORY. WE ARE INSEPARABLY CONNECTED TO OUR LAND, ITS WATER, AIR, WILDLIFE AND PLANTS. WHAT HAPPENS TO ONE PART IMPACTS THE OTHER PARTS.

OUR PEOPLE USE DIFFERENT LOCATIONS THROUGHOUT OUR TER-RITORY OF RIVERS, MOUNTAINS AND LAKES, PLANNING OUR TRIPS WITH THE BEST TIMES TO HUNT AND FISH, HARVEST FOOD AND GATHER MEDICINES. THE LESSONS OF LIVING ON THE LAND ARE A LARGE PART OF THE INHERITANCE PASSED ON FROM ST'AT'IMC ELDERS TO OUR CHILDREN.

TO ALL VISITORS TO THE AREA, PLEASE BE RESPECTFUL OF THE LANDS, WATER, VEGETATION, WILDLIFE, CUSTOMS AND TRADITIONS.





## WELCOME TO THE SPECTACULAR DISTRICT OF LILLOOET LOCATED IN THE TRADITIONAL TERRITORY OF THE ST'AT'IMC NATION!

AS ONE OF THE OLDEST TOWNS IN THE PROVINCE, LILLOOET'S HISTORY IS THE HISTORY OF BRITISH COLUMBIA.

ONCE THE LARGEST SETTLEMENT WEST OF CHICAGO AND NORTH OF SAN FRANCISCO AS WELL AS THE TERMINUS OF THE FIRST ROAD BUILT INTO THE INTERIOR OF B.C., LILLOOET'S GOLDEN MILES OF HISTORY TOUR IS NAMED FOR THE WEALTH OF GOLD DUST MINED FROM THE DOWNTOWN SECTION OF MAIN STREET THAT ALSO BECAME THE SUPPLY HUB FOR THE CARIBOO GOLDFIELDS.

IF YOU WANT TO LEARN MORE ABOUT THE EPIC EARLY HISTORY OF BRITISH COLUMBIA, PICK UP A MAP OF LILLOOET'S GOLDEN MILES OF HISTORY TOUR AT LILLOOET MUSEUM AND VISITOR'S CENTRE OR AT PARTICIPATING MERCHANTS.

## Historical Panels

- 1. The Fraser River
  Tacoutche Tesse The Mighty One
- 2. The Gold Rush
- 3. The Bridge River Hydro System
- 4. The Declaration of the Lillooet Tribe
- 5. St. Mary the Virgin Anglican Church The History of the Lillooet Museum
- 6. Muticultural Lillooet
- 7. The Chinese in Lillooet

- 9. The Story of Miyazaki Heritage House
- Ntgwixw refers to the area in the St'át'imc catch salmon
- 8. Japanese Canadians in Lillooet
- 16. White Sturgeon, Bats & Osprey 17. Welcome Highway 99 North
  - 18. Welcome Highway 99 South

10. Sir Matthew Baillie Begbie

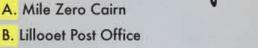
11. The History of Agriculture in Lillooet

Highways and Byways of Lillooet

13. The Pacific Great Eastern Railway

14. Vernon Pick and Walden North

vicinity of the Old Bridge where



Historical Plaques

- C. Chinese Rock Piles
- D. District of Lillooet Office
- E. Old Camel Barn
- F. Old Newspaper Office
- G. Old Bridge

